Transforming Personal Artifacts into Probabilistic Narratives

Setareh Rafatirad

Department of Applied Information Technology George Mason University Fairfax, VA 22030 srafatir@gmu.edu

Abstract

An approach focused on inferring probabilistic narratives from personal artifacts (including photographs) is presented in this work using personal photos metadata (timestamp, location, and camera parameters), formal event models, mobile device connectivity, external data sources and web services. We introduce plausibility measure the occurrence-likelihood of an event node in the output graph. This measure is used to find the best event among the merely possible candidates. In addition, we propose a new clustering method that uses timestamp, location, and camera parameters in the EXIF header of the input photos to create event boundaries used to detect events.

1 INTRODUCTION

The technology of current smart phones comes with multiple sensors like camera, and GPS, which enables the device to record time, GPS location, and camera parameters with the photo's EXIF header. There is a high-demand for searching through personal photo archives to relive the events evidenced by the photos. Annotating personal artifacts with expressive tags supports this demand. We propose a technique that automatically creates a context-aware event graph by combining event models with contextual information related to personal photos and information, and heterogeneous data sources. Our technique automatically computes the occurrence-likelihood for the event nodes in the output graph; we refer to this value as plausibility measure. Events are key cues to recall personal photos (Naaman, 2004); they can be used to create searchable description metadata for them. Events, in general, are structured and their subevents have relatively more expressive power (Rafatirad, 2009), e.g., the event Giving a Talk is more expressive than its superevent, Professional Trip. In addition, instance events are contextual and should be augmented with

Kathryn B. Laskey

Department of
Systems Engineering and Operations Research
George Mason University
Fairfax, VA 22030
klaskey@gmu.edu

context cues (like place, time, weather). This makes instance events more expressive than event types. For example, the instance event Giving a Talk at UCF at most two hours before meeting with Ted on a windy day is far more expressive than the event type Giving a Talk. We define flexible expressiveness as follows: a) multi-granular conceptual description: provides conceptual hierarchy in multiple levels using containment event relationships e.g. subevent-of, subClassOf; b) multi-context adaptation of conceptual description: adapts a concept to multiple contextual descriptions (e.g., event type visit-landmark may have two instances; one instance associated with Forbidden City and the other to Great Wall of China). Consider the following example: A person takes a photograph at an airport less than 1 hour after his flight arrives. To explain this photograph, we first need the background knowledge about the events that generally occur in the domain of a trip. These semantics can only come from an event-ontology that provides the vocabulary for event/entity and event relationships related to a domain. An event-ontology allows explicit specification of models that could be modified using context information to provide very flexible models for high-level semantics of events. We refer to this modification as Event Ontology Augmentation or EOA. It constructs a more robust and refined version of an event-ontology either fully or semi-automatically. Secondly, given the uncertain metadata of a photo (like GPS that is not always accurate), the event type that the photo witnesses is not decisive; it might either be rent a car, or baggage claim that are two possible conclusions sometimes no single obvious explanation is available, but rather, several competing explanations exist and we must select the best one. In this work, reasoning from a set of incomplete information (observations) to the most related conclusion out of all possible ones (explanations) is performed through a ranking algorithm that incorporates the plausibility measure; this ranking process is used in EOA.

Problem Formulation

We assume that every input photo has context information (specifically, timestamp, location, and camera parameters) and a user/creator. Each photo belongs to a photo stream P of an event with a basic domain event-ontology O(V,E) whose nodes (V) are event/entity classes, and edges (E) are event/entity relationships, handcrafted by a group of domain experts. We assume that there is a bucket (B) in which external data sources are represented with a schema. The sources in B can be queried using the metadata of the input photographs and information about the associated user. Given P, B, O, and information associated to the user, how does one find the finest possible event tag that can be assigned to a photo or a group of similar photographs in P?

Solution Strategy: We propose Event Ontology Augmentation (EOA) technique described as follows: select a relevant domain event ontology O(V, E) through the information related to both the user and P. Using P, B, O, and the user information, infer S that consists of the best relevant subevent categories to Pwhere $S \subseteq V$. An event category in S is the most plausible one among other competing candidates that have failed to be selected. For each competing candidate s_i , a plausibility measure m_{ij}^p is calculated using function f to rank s_i and indicate how much it is relevant to c_j such that $c_j \subset P$ and c_j is a group of similar photographs: $f(s_i, c_j) = m_{ij}^p$. Next, augment S using the information from B to obtain expressive event tags T. We define an event tag $t_i^e \in T$ as a subevent of an event that either exists in O, or can be derived from O such that t_i^e is the finest subevent tag that can be assigned to a group of similar photos. Also, if t_i^e is an assignable tag to any photo, and t_i^e does not exist in O, we intend to augment O by adding t_i^e to O using the shortest composition path such that the constraints governing O are preserved. Simply put, the final step is adding T to O by preserving the rules that govern O if $T \notin O$. The output is an extension to O that is referred as O_r . We argue that O_r (see fig 1) can be used for an event recognition task in photo annotation applications. The key insight in our proposed approach is to infer event characteristics from the image metadata, information about the user, ontological event model, mobile device connectivity, web services, and external data sources. We argue that attribute values related to an inferred event need to be obtained, refined, and validated as much as possible to create very expressive and reliable metadata for digital photographs and facilitate image search and retrieval. Fig 4 depicts the processing components of our proposed approach in the context of personal photo annotation. Several event semantics are utilized in this work like spatiotemporal attributes/constraints of

events, subevent structure, and spatiotemporal proximity. Unlike machine learning approaches that are limited to the training data set and require an extensive amount of annotation, we propose a technique in which existing knowledge sources are modified and expanded with context information in personal data sources (like Google Calendar, and social interactions). public data sources (like public event/weather directories, local business databases), and digital media archives (like personal photographs). With this knowledge expansion, new infrastructures are constructed to serve relevant data to communities. Event tags are propagated with event title, place information (like city, category, place name), time, weather, etc. Our proposed technique provides two unique key benefits as follows: 1) A sufficiently flexible structure to express context attributes for events such that the attributes are not hardwired to events, but rather they are discovered on the fly. This feature does not limit our approach to a single data set; 2) leveraging context data across multiple sources could facilitate building a consistent, unambiguous knowledge base.

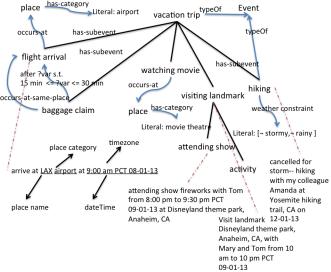


Figure 1: An Example of Augmented Event Ontology. EOA has several challenges: a) we need a language that can model different types of entity properties and relationships related to a domain. OWL is widely used for developing ontologies. However, this language is limited in terms of its capability of describing the semantics of events. A major challenge is to create an extension of OWL and provide the grammar for that extension; b) collecting and combining information from multiple sources is a daunting task. It needs a general mechanism to automatically query sources and represent the output. It also needs a validation mechanism to ensure the coherency of the obtained data; c) currently, publicly available benchmark data sets such as those offered by TRECVid do not suit the purpose of this research (they deal with low level events

i.e.,activities). However, higher-level events have relatively more contextual characteristics; d) according to the useful properties of photoset, relevant event categories in the model must be discovered. This paper is organized as follows: in section 2, we review the prior art for annotating photos; in section 3 we explain our clustering method; in section 4 and 5, our solution strategy is explained; followed by section 6 that demonstrates our experiments, and section 7 which is the conclusion.

2 RELATED WORK

The important role of context in image retrieval is emphasized in (Datta, 2008) and (Jain, 2010). Context information and ontological event models are used in conjunction by (Viana, 2007, 2008), (Fialho, 2010). (Cao, 2008) presents an approach for event recognition in image collections using image timestamp, location, and a compact ontology of events and scenes. In this work, event tags do not address the subevents of an event. (Liu, 2011) reports a framework that converts each event description from existing event directories (like Last.fm) into an event ontology that is a minimal core model for any general event. This approach is not flexible to describe domain events (like 'trip') and their structure (like 'subevent' structure). (Paniagua, 2012) propose an approach that builds a hierarchy of events using the contextual information of a photo based on moving away from routine locations, and string analysis of English album titles (annotated by people) for public web albums in Picasaweb. The limitations of this approach are: 1) human-induced tags are noisy, and 2) subevent relationship is more than just spatiotemporal containment. For instance, albeit a 'car accident' may occur in the spatiotemporal extent of a 'trip', it is not part of the subevent-structure of the 'trip'. According to (Brown, 2005), events form a hierarchical narrative-like structure that is connected by causal, temporal, spatial and subevent relations. If these aspects are carefully modeled for events, they can be used to create a descriptive knowledge base for interpreting multimedia data. The importance of building event hierarchies is also addressed in (Rafatirad, 2009) where the main focus is on the issues of event composition using the subeventOf relationship between events. In (Rafatirad, 2011), an image annotation mechanism is proposed that exploits context sources in conjunction with subevent-structure of an event. The limitation of this approach is no matter how much an event category is relevant to a group of photos in a photo stream, it is used in photo annotation. As a result of this operation, the quality of annotation degrades.

3 CLUSTERING

We consider two images to be similar if they belong to the same type of event. Partitioning a photo stream based on the context of its digital photographs can create separate event boundaries for the photos related to one event (Pigeau, 2005). An event is a temporal entity. However, using time as the only dimension in clustering means ignoring other context semantics about events. Much better results can be obtained with time and location information. (Gong, 2008) propose a framework for photo stream from single user that applies hierarchical mixture of Gaussian models based on context information including time, location, and optical camera parameters (such as ISO, Focal Length, Flash, Scene Capture Type, Metering Mode, and Subject Distance). In photos, optical camera parameters provide useful information related to the environment at which an event occurs, like 'indoor', 'outdoor', and 'night' (Sinha, 2008). We propose an agglomerative clustering that partitions a photo stream hierarchically according to the context information of photos, specifically timestamp, location, and Optical Camera Parameters (OCP). Agglomerative clustering has several advantages; it is (a) fully unsupervised, (b) applicable to any attribute types, and (c) clusters can be formed flexibly at multiple levels (from coarser to finer). In general, larger events like 'trip' are often described using spatiotemporal characteristics whereas the subevent structure is limited by space and time. However, the depth of a spatiotemporal agglomerative clustering dendrogram can be extended using OCP to refine the precision of the clusters. Our clustering approach is described as follows: primarily, a photo stream is partitioned using timestamp, gpslatitude, and gps-longitude; the blue cluster structure in Fig 2, referred as ST-cluster tree, shows the output for this stage of the clustering. Next, for each STcluster in the blue structure, its content is partitioned based on OCP to create ST-OCP cluster tree. The orange structure in fig 2 shows the output of this stage. Although the orange hierarchy extends the blue one, it is important to know that these two structures are orthogonal to each other. We refer to this approach as ST-OCP Agglomerative Clustering. We asked 20 people (including the owner of photos, the people in the photos, and third party judges) to relatively assign a number to the result of each clustering experiment between the range of 0 to 6 based on the event boundaries produced by our clustering approach. This experiment was conducted on 30 different photo streams captured in different cities inside US. Our technique did a better job compared to the other agglomerative clustering approaches in terms of providing coarser and finer precision for event and subevent boundaries. We compared the dendrograms of ST (location and time), ST-OCP (our approach), OCP, and STOCP

clustering (in which location and time and OCP attributes are used together in the distance function). The arrangement of clusters depends on the image attributes used in the clustering. The photos are sorted in chronological order. Image content features are not used in these cluster arrangements. The equation ${}^{OCP} \prec S \prec T \prec STOCP \prec ST \prec ST - OCP$ shows that the arrangement of clusters improved from left to right — S and T, respectively, mean that agglomerative clustering is conducted using the location, and the timestamp attributes of photos. We used single linkage clustering and Euclidean distance in our clustering technique. However, one can use other approaches and refine the results

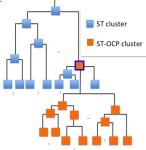


Figure 2: ST-OCP Agglomerative Clustering.

4 EOA

We present the observations with a set of descriptors. Each descriptor is a formula for a photo or a cluster — a cluster is a group of contextually similar photos. In this section, we show that it is feasible to go from a set of descriptors D to the best subevent category, when the following conditions are satisfied: (a) the descriptors in D are consistent among themselves, (b) the descriptors in D satisfy subevent categories, (c) axioms of a subevent category are consistently formulated in an event ontology, and (d) the inferred subevent categories are sound and complete.

4.1 EVENT MODEL

We use a basic derivation of E* model (Gupta, 2011) as our core event model, to specify the general relationships between events and entities. Specifically, we utilized the relationships *subeventOf*, which specifies the event structure and event containment. The expression e_1 subeventOf e_2 indicates that e_1 occurs within the spatiotemporal bounds of e_2 , and e_1 is part of the regular structure of e_2 . Additionally, we used the spatiotemporal relationships like occurs-during and occurs-at to specify the space and time properties of an event. The time and space model in this work is mostly derived from E*. We use the relationships co-occurring-with, and co-located-with, spatially-near, temporal-overlap, before, and after to describe the spatiotemporal neighborhood of an event. We used several other relationships to describe additional constraints about events (e.g., e_1 has-ambient-constraint

A, and A has-value indoor). To express a certain group of temporal constraints, we utilized some of Linear Temporal Logic, Metric Temporal Logic, and Real-Time Temporal Logic formulas (Koymans, 1990), (Alur, 1991). We developed a language \mathcal{L} with a syntax and grammar as an extension to OWL to embrace complex temporal formulas. Further, we extended the language to support a combination of classical propositional operators, linear spatial constraints, and spatial distance functions which can not be expressed in OWL; equation $f_{eucDist}(e_1, e_2, @ \leq 100)$ shows a relative spatial constraint in \mathcal{L} , which states the event e_1 occurs at most 100 meters away from the place at which event e_2 occurs.

Domain Event Ontology

A domain event ontology provides specialized taxonomy for a certain domain like trip, see fig 3. The Miscellaneous subevent category in this model is used to annotate the photos that are not matched with any other category. The general vocabulary in a core event model is reused in a domain event ontology. For instance, Parking in fig 3, is a subClassOf of Occurrent (or event) concept in the core event ontology. Also, relationships like subeventOf are reused from the core event ontology. We assume that domain event ontologies are handcrafted by a group of domain experts.

4.2 DESCRIPTOR REPRESENTATION MODEL

We represent a descriptor using the schema in script $\{type_d : value_d, confidence_d : val\}, \text{ in which } type_d,$ value_d, and val indicate the type, value, and certainty (between 0 and 1) of the descriptor, respectively. For instance, the descriptor $\{Flash: `off`, confidence:$ 1.0} for a photo, states that the flash was off when the photo was captured with 100% certainty. Photo and cluster descriptors follow the same representation model, however the rules for computing the value of $confidence_d$ are different. We will describe these rules in the following paragraphs. The descriptor model of a cluster includes two fields in addition to that of a photo: plausibility-weight ≥ 0 , and implausibilityweight < 0. Later, we will explain the usage of these fields. All descriptors are either direct or derived. For photo descriptors, by convention, we assume that a direct descriptor is straightly extracted from the EXIF metadata of a photo, and its confidence is 1, as in the above example. The direct descriptors that we used in this paper are related to time, location, and optical parameters of photos like GPSLatitude, GPSLongitude, Orientation, Timestamp, and Exposure Time. For a derived descriptor like {sceneType : 'indoor', confidence: 0.6}, the descriptor value 'indoor' is computed using direct descriptors like Flash, through a sequence of computations that extract information from a bucket of data sources. Some of these descriptors are $PlaceCategory^{1}$, and $HoursOfOperation^{2}$. The confidence score is obtained from the processing unit used

¹The nearest local business category to a photo's location.

²The hours during which a local business is open.

to compute the descriptor value — we developed several information retrieval algorithms for this purpose including the tools in our lab (Sinha, 2008). If a descriptor value is directly extracted from an external data source, $confidence_d$ is equal to 1. Direct descriptors of a cluster must represent all photos contained in it; some of these descriptors represent boundingbox, time-interval, and size of the cluster. The confidence value for direct descriptors is equal to 1, for instance, the descriptor $\{size : 5, confidence_d : 1.0\}$ indicates the number of photos in a cluster. Given a photo p_i in a photo stream P, and the cluster c that groups p_i with the most similar photos in P, a processing unit produces the descriptors of c using the descriptors of the photos in c, and more importantly, this process is guided by the descriptors of p_i . Every photo in c must support every derived descriptor of p_i ; such cluster is referred as a sound cluster for p_i , and the derived descriptors for c are represented by the distinct union of the derived descriptors of the photos in c. For a derived cluster descriptor d, the value of $confidence_d$ is calculated using the formula in equation 1, in which |c| is the size of the cluster, p_i is every photo in c that is represented by d, and $g(p_i, d)$ gives the confidence value of d in p_j . To find a sound cluster for a photo, the hierarchical structure that is produced by the clustering unit, is traversed using depth-first search — the halting condition for this navigation, if no sound cluster was found, is when current cluster is a leaf node. $confidence_d = \frac{1}{|c|} \times \sum g(p_j, d) \tag{1}$ **Descriptor Consistency**

$$confidence_d = \frac{1}{|c|} \times \sum g(p_j, d) \tag{1}$$

Consistency among a set of descriptors is a mandatory condition to infer the best possible conclusion from it. We make sure that consistency exists among the descriptors of a photo as well as the descriptors of a cluster, using entailment rules described below. (a) $v_i \rightarrow v_k$: if v_i implies v_k , then the rules for v_k must also be applied to v_i . This is referred as transitive entailment rule. For instance, suppose a photo/cluster has the following $\begin{array}{l} {\rm description,} \ 'outdoorSeating: true' \ ; \ 'sceneType: \\ {outdoor';} \ 'weatherCondition: storm', \ which \ implies \end{array}$ that the nearest local business (e.g. restaurant) to the photo/cluster, offers outdoorSeating, and the weather was stormy when the photo(s) were captured. Given the sequence of rules below,

 $outdoor Seating \land outdoor \rightarrow fineWeather; fineWeather \rightarrow \neg storm$

rule $outdoorSeating \land outdoor \rightarrow \neg storm$ is entailed that indicates an inconsistency among the descriptors of a photo/cluster. (b) $v_i \rightarrow func_{remove}(v_k)$: v_i implies removing the descriptor v_k . This is referred as a deterministic entailment rule. (c) $v_i \wedge v_k \rightarrow truth \ value$: rules of this type are referred as non-deterministic entailment rules in which the inconsistency is expressed by a false truth value e.g. $closeShot \wedge landscape \rightarrow$ In that case, further decisions on keeping, modifying, or discarding either of the descriptors v_i or v_k will be based on the confidence value assigned to each descriptor — this operation is referred as update, which is executed when an inconsistency occurs between two candidate descriptors. The following rules are used by this process: (a) for two descriptors

with the same type, the descriptor with lower confidence score is discarded, (b) for two descriptors with different types, the one with lower confidence score gets modified until the descriptors are consistent. The modification is defined as either negation or expansion within the search space. In case of negation, e.g. $\neg outdoor \rightarrow indoor$, the confidence value for indoor descriptor is calculated by subtracting the confidence value of outdoor descriptor from 1. An example of expansion is increasing a window size to discover more local businesses near a location. To avoid falling inside an infinite loop, we limit the count of negation, and the size of search space during expansion, by a threshold. We assign null to the descriptor that has already reached a threshold and is still inconsistent. null is universally consistent with any descriptor. The vocabulary that is used to model the descriptors for a photo/cluster is taken from the vocabulary that is specified in the core event model.

4.3 BUCKET OF DATA SOURCES

We represent each data source with a declarative schema, using the vocabulary of the core event model. This schema indicates the type of source output, as well as the type of input attributes a source needs to deliver the output. Data sources are queried using the SPARQL language. The following script shows an example used to query a source; var_1 is a query variable (output that must be delivered by the source); $attr_1$ is the input attribute of the source; $class_w$ indicates a class type, and rel_a indicates a relationship. The class types and relationships used in such queries are constructed using the vocabulary of the core event model.

```
SELECT ?var_1 FROM < SourceURI > WHERE\{
 attr_1\ core: typeOf\ class_w;\ var_1\ core: typeOf\ class_u;
 ?var_1 \ core : rel_a \ ?x; \ ?x \ core : rel_b \ ?y; \ ?y \ core : rel_d \ attr_1.
```

The above query is constructed automatically using the schema of data sources, and the available information. Simply put, a source is selected if its input attributes match the available information I. At every iteration, I is incrementally updated with new data that is delivered by a source. The next source is selected if its input attributes are included in I. This process continues until no more source with matching attributes is left in the bucket B.

4.4 EVENT INFERENCE

From a set of consistent cluster descriptors (observations), we developed an algorithm to infer the most plausible subevent category described in a domain event ontology. This algorithm, uses the domain event model, which is a graph; we represent this graph with the notation O(V, E) in which V includes event classes, and E includes event relationships. Traversing the event graph O starts with the root of hierarchical subevent structure. The algorithm visits event candidates in E through some of the relationships in E like subeventOf, co-occurring-with, co-locatedwith, spatially-near, temporal-overlap, before, and after — these relationships help to reach other event

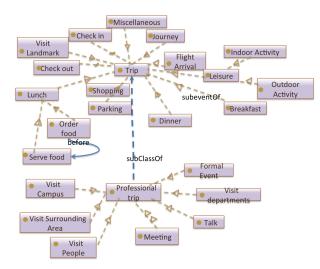


Figure 3: An event ontology for the domain professional trip.

candidates that are in the spatiotemporal neighborhood of an event. An expandable list, referred as L_v , is constructed from E, to maintain the visited event/subevent nodes during an iteration i — if an event is added to L_v , it cannot be processed again during the extent of i. At the end of each iteration, L_v is cleared. In every iteration, the best subevent category is inferred through a ranking process, from a set of consistent observations. We introduce $Measure\ of\ Plausibility\ (m^p_{ij})$ to rank event candidates, and find the most plausible subevent category. We compute m_{ij}^p using 2 parameters (a) granularity score (w_q) , and (b) plausibility score (w_{AX}) . w_q is equivalent to the level of the event in the subevent hierarchy in the domain event ontology. To compute w_{AX} , we used 'plausibility-weight' (w^+) and 'implausibilityweight' (w^{-}) which are two fields of a cluster descriptor. The value of w^+ is equal to the confidence value assigned to a descriptor, and the value of w^- is equal to $-w^+$. If a descriptor could not be mapped to any event constraint, w_{AX} remains unchanged. If a descriptor with $w^+ = \alpha$ satisfies an event constraint, then w^+ is added to w_{AX} , otherwise, w^- is added to w_{AX} (i.e., $w_{AX} = w_{AX} - \alpha$). The only exception is for the cluster descriptors time-interval and boundingbox; if either one of these descriptors satisfies an explanation, then $w^+ = 1$; in the opposite case, $w^- \leq -100$ when a cluster has no overlap with the spatiotemporal extent of an event s_i , $w^- \leq -100$ makes s_i the least plausible candidate in the ranking. According to the formula in 4.4, w_{AX} also depends on the fraction of satisfied event constraints; N is the total number of

constraints for an event candidate.
$$w_{AX} = \frac{1}{N} \sum w_{AX}^{j} , 1 \le j \le N$$
 (2)

The following instructions are used to compare two event candidates e_1 and e_2 : when e_1 is subsumed by e_2 , m_{ij}^p for each event candidate is normalized using the formula in equation 3, in which $e_i \equiv e_1$ and $e_j \equiv e_2$, otherwise, $e_i.m_{ij}^p = e_i.w_{AX}$. The candidate with the highest m_{ij}^p is the most plausible subevent category.

$$e_i.m_{ij}^p = \frac{e_i.w_{AX}}{\max(e_i.w_{AX}, e_j.w_{AX})} + \frac{e_i.w_g}{\max(e_i.w_g, e_j.w_g)}$$
(3)

When a subevent category is inferred from a set of observations, it will not be considered again as a candidate for the next set of observations. Event inference halts if no more subevent category is left to be inferred from the domain event ontology.

4.5 REFINEMENT, VALIDATION, EXTENSION

The inferred subevent categories E' are refined with the context data extracted from data sources in the bucket B, through the refinement process. First, let us elaborate this process by introducing the notion of seed event, which is an instance of an inferred category in E', which is not yet augmented with information. An augmented seed-event is an expressive event tag. The seed-event is continuously refined with information from multiple sources. Our algorithm uses a

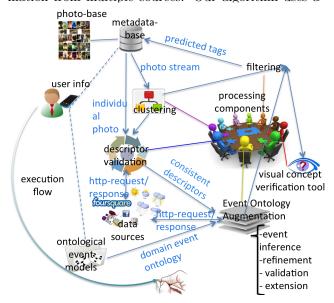


Figure 4: The Big Picture. Photos and their metadata are stored in photo-base and metadata-base respectively. Using $user\ info,$ including events' type, time, and space in a user's calendar, a photo stream is queried, and its metadata is passed to clustering. In descriptor validation, a set of consistent descriptors is obtained from the cluster that best represents an individual photo — the component event inference uses these descriptors in addition to a domain event ontology that is selected according to user info. EOA derives the most relevant subevent categories to the input photo stream, and refines the derived categories by propagating their instances with the information extracted from data sources. The subevent tags are then validated using external sources. These tags are added to the event ontology (extension) — the extended event ontology is used in filtering that integrates visual concept verification tool. In this stage, first, irrelevant cluster branches are pruned. Next, for each matched cluster, less relevant photos to a subevent tag are filtered. The output is a set of photos labeled with some tags; these tags are then stored as new metadata for the photos. The remaining photos are tagged as miscellaneous.

similar strategy to what we described earlier in subsection 4.3. The only difference is that the attributes of a data source at each iteration is supplemented by the user information and the attributes of a seed-event (I) that is represented with the same schema that is described in the event ontology. Given a sequence of input attributes, if a data source returns an output-

array of size K, then our algorithm creates K new instances of events with the same type as in the seedevent, and augments them with the information in the output-array. The augmented seed-events are added to I for the next iteration; I is constantly updated until all the event categories in E' are augmented, and/or there is no more data source (in the bucket B) to query. To avoid falling into an infinite loop of querying data sources, we set the following condition: a data source cannot be queried more than once for each seed-event. We defined some queries manually that are expressed through the relative spatiotemporal relationships in the event ontology, and the augmented seed-events; these queries are used to augment the seed-events with relative spatiotemporal properties. When a seed-event gets augmented with information, our technique validates the event tag by using the event constraints, augmented event attributes, and a sequence of entailment rules that specify the *cancel* status for an event. For instance, if the weather attribute for an event is heavy rain, and the weather constraint fine weather is defined for an event, then the status of the event tag becomes canceled. After the validation, event tags are added to the domain event ontology by extending event classes through typeOf relationship. This step produces an augmented event ontology that is the extended version of the prior model (see fig 1).

5 FILTERING

Filtering is a two-step process; (1) redundant and irrelevant clusters are pruned from the hierarchical cluster structure produced by the *clustering* component, see fig 5-step-1. Equation 4 describes the *prune-rule*, and *match-rule* in this step. *traverse-rule* in equation 4 is used to visit cluster nodes— c implies cluster.

$$\neg Inside_{ST}(tag_e, c) \rightarrow Prune(c).$$
 (4)

$$Inside_{ST}(c, tag_e) \rightarrow Match(c, tag_e).$$
 (5)

$$Inside_{ST}(tag_e, c) \wedge hasChild(c) \rightarrow Trvs(c.child).$$
 (6)

(2) filter redundant photos from the matched cluster, see fig 5-step-2. This is accomplished by applying the context and visual constraints of the expressive tag that is matched to the cluster. We used a concept verification tool³ to verify the visual constraints of events using image features. This tool uses pyramids of color histogram and GIST features. Filtering operation is deeply guided by the expressive tags. During this operation, subevent relations are used for navigating the augmented event model.

6 EXPERIMENTAL EVALUATIONS

We focused on 3 domain scenarios vacation, professional trip, and wedding.

6.0.1 Experimental Data Set

We crawled Flickr, Picasaweb, and our lab data sets. Based on the assumption that people store their per-

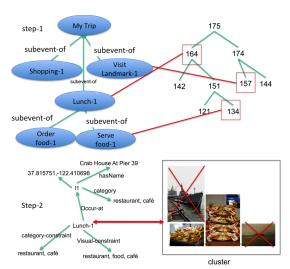


Figure 5: Filtering Operation.

sonal photos according to events, we collected the data sets based on time, space, and event types (like travel, conference, meeting, workshop, vacation, and wedding). We developed some crawlers to download about 700 albums of the day's featured photos. In addition. we crawled photo albums uploaded since the year 2010; the reason was that most of the older collections did not contain geo-tagged photos. After 4 months, we collected 84,021 albums (about 6M photos) from which only 570 albums (about 60K photos) had the required EXIF information containing location, timestamp, and optical camera parameters. We ignored the albums a) smaller than 30 photos, b) with non-English annotations. The average number of photos per album was 105. We used the albums from the most active users based on the amount of user annotation; we ended up with a diverse collection of 20 users with heterogeneous photo albums in terms of time period and geographical sparseness. The geographic sparseness of albums ranged from being across continents, to cities of the same country/state. Some of the users return to prior locations, and some do not. Fig 6 sketches the geographic distribution of our data set. We noticed that data sources do not equally support all the geographic regions; for instance, only a small number of data sources supported the data sets captured inside India. The photos for vacation/professional-trip domains have higher temporal and geographical sparseness compared to photos related to wedding domain. The number of albums for vacation domain exceeds the other two.

6.0.2 Experimental Set-Up

We picked the 4 most active users (based on the amount of user annotation) from our non-lab, down-loaded data set, and 2 most active users from our lab data set (based on the number of collections they own). As ground-truth for the lab data set, we asked the

³http://socrates.ics.uci.edu/Pictorria/public/demo

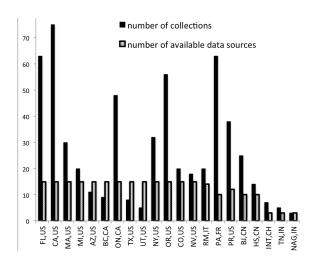


Figure 6: Data set geographical distribution. The black bars show the number of albums in each geographic region, and the gray bars show the number of data sources that supported the corresponding geographic region.

owners to annotate the photos using their personal experiences, and an event model that best describes the data set, while providing them with three domain event ontologies (wedding, professional trip, and vacation). For the non-lab data set, the ground truth provides a manual and subjective event labeling done by the very owner of the data set being unaware of the experiments. Because of the subjective nature of the non-lab data set, the event types that were not contained in the event domain ontology are replaced with event type miscellaneous that is an event type in every domain event ontology in this work. For each experiment, we compute standard information retrieval measures (precision, recall, and F1-measure), for the event types used in tags. In addition to that, we introduce a measure of correctness for event tags. The score is obtained based on multiple context cues. For instance, label meeting with Tom Johnson at RA Sushi Japanese Restaurant in Broadway, San Diego, during time interval "blah" in a sunny day, in an outdoor environment, specifies type of the event, its granularity in the subevent hierarchy, place, time, and environment condition. We developed an algorithm that evaluates each cue with a number in the range of 0 to 1 as follows: 1) event type: wrong = 0, correct = 1, somehow correct = $\frac{L_p}{L_{TP}}$ such that L_p is the subevent-granularity level for a predicted tag and L_{TP} is the subevent granularity level for the true-positive tag (the predicted tag is the direct or indirect superevent of the true-positive tag i.e., $\frac{L_p}{L_{TP}} \le 1$); 2) place: includes place name, category and geographical region. If the place name is correct, score I is assigned and the other attributes will not be checked. Otherwise, 0 is assigned; for the category and/or geographical region if correct, score 1 is assigned, and 0 otherwise. The average of these values represent the score for place; 3) for weather, optical, and visual constraint: wrong=0, correct =1, unsure = 0.5; 4) time interval: if the predicted event tag occurs anytime during the true-positive event tag, 1 is the score, otherwise 0. The average of the above scores represents the correctness measure for a pre-

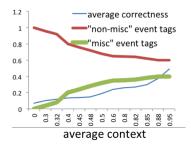


Figure 7: Role of context in improving the correctness of event tags.

dicted event tag. We introduce average correctness of annotation that is calculated using the formula in equation 7, where w_j is the score for the j^{th} predicted tag.

 $\overline{correctness} = \frac{\sum_{j=1}^{L} w_j}{L} \; ; \; \overline{context} = 1 - \overline{Err}$ (7)

The metric $\overline{context}$ in equation 7 is used to measure the average context provided by data sources for annotating a photo stream; parameter \overline{Err} is the average error related to the information provided by data sources used for annotating a photo stream ($0 \le$ \overline{Err} < 1); the following guidelines are applied automatically, to measure this value: (a) if the information in a data source is related to the domain of a photo stream, but it is irrelevant to the context of the photo stream, assign error-score 1. For instance, data source TripAdvisor returns zero results related to Things-To-Do for the country at which a photo stream is created. Also, if a photo stream for a vacation trip does not include any picture taken in any landmark location, TripAdvisor does not provide any coverage; (b) assign error-score 0 if the type of a source is relevant as well as its data (i.e. non-empty results); (c) if the data from a relevant source is insufficient for a photo stream, assign error-score 0.5. For instance, only a subset of business venues in a region are listed in data source Yelp; as a result, the data source returns information for less than 30% of the photo stream; (d) for a data source, multiply the error-score by a fraction in which the numerator is the number of photos tagged using this data source, and the denominator is the size of the photo stream. Do this for all the sources and obtain the weighted average of the error-scores. The result is Err. The implication of our result in fig 7 is as follows: while the correctness of event tags (for a photo stream of an event) peaks with the increase in $\overline{context}$, relatively, smaller percentage of photos are tagged using non-miscellaneous events, and larger percentage of photos are tagged using *miscellaneous* event. This means if the suitable event type for a group of photos does not exist in an event ontology, the photos are not tagged with an irrelevant non-miscellaneous event; instead, they are tagged with miscellaneous event which means other. The right side of the figure indicates that even though the number of miscellaneous and

non-miscellaneous event tags does not change, the correctness is still increasing; this means that the tags get more expressive since more context cues are attached to them. The quality of annotations is increased when more context information is available. This shows that event ontology by itself is not as effective as augmented event ontology. We demonstrate three classes of experiments in table 1. This table shows the average values (between 0 to 1) for the measure metrics discussed earlier (precision, recall, F1, *correctness*). We use the work proposed in (Paniagua, 2012) as a baseline. It is based on space and time to detect event boundaries in conjunction with using English album descriptions. This baseline approach, with F1-measure about 0.6 and correctness of almost 0.56, illustrates that time and space are important parameters to detect event boundaries. On the other hand, the baseline approach is limited to using only spatiotemporal containment for detecting subevent hierarchy, it does not support other types of relationships among events (like co-occurring events, relative temporal relationships) and other semantic knowledge about the structure of events. Also, it requires human-induced tags which are noisy. For the second set of experiments, we use an event domain ontology without augmenting it with context information. This approach gives worse results since the context information is disregarded during detecting event boundaries. It provides the F1-measure of almost 0.32 and correctness of 0.13. Our last experiment leverages our proposed approach, and achieves F1-measure of about 0.85, and correctness of 0.82. Compared to our baseline approach, we obtain about 26% improvement in the quality of tags which is a very promising result.

6.0.3 CPU-Performance

The running time for EOA, and visual concept verification is shown in fig 8, which illustrates the results for data sets of two sources i.e., lab, and non-lab (including Flickr, and Picasaweb), and three event domains.

Stage 1: Intra-Domain Comparison

In general, we found smaller number of context sources for wedding data sets compared to the other two domains; as a result, the EOA process exits relatively faster, and the running time for the concept verification process increases. We observed the correctness of event tags degrades when EOA process exists fast. This observation confirms the findings of fig 7.

Stage 2: Intra-Source Comparison

Within each domain, we compared the cpuperformance among lab and non-lab data sets; EOA exits relatively faster for non-lab data sets. The justification for this observation is that we could obtain user-related context like facebook events/check-ins from our lab users (U3, U4), but such information was missing in the case of non-lab data sets. This absence of

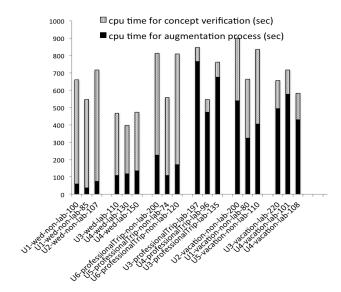


Figure 8: CPU-Time for experimental data sets of the 6 most active users. Each data set is represented by its owner, domain type, source, and size. The domain wed implies wedding domain.

Table 1: Results for automatic photo annotation for the data sets owned by the 6 most active users.

Users		U1	U2	U3	U4	U5	U6
baseline	prec	0.65	0.58	0.39	0.53	0.74	0.61
	recall	0.89	0.4	0.61	0.64	0.8	0.43
	f1	0.75	0.47	0.48	0.6	0.77	0.5
	corr	0.63	0.62	0.52	0.62	0.28	0.69
event ontology	prec	0.41	0.17	0.3	0.48	0.12	0.53
	recall	0.4	0.2	0.5	0.43	0.24	0.3
	f1	0.4	0.18	0.37	0.45	0.16	0.38
	corr	0.2	0.08	0.12	0.2	0.03	0.19
proposed	prec	0.74	0.83	0.95	0.92	0.88	0.79
	recall	0.91	0.93	0.88	0.7	0.97	0.82
	f1	0.81	0.88	0.91	0.79	0.92	0.8
	corr	0.8	0.75	0.85	0.79	0.9	0.88

information impacts wedding data sets the most, since the context information in the wedding scenario largely includes personal information such as guest list, and wedding schedule that are not publicly available on photo sharing websites. In professional Trip scenario, this impact is smaller than wedding, and larger than vacation; the missing data is due to the lack of context information related to personal meetings, and conference schedules. In vacation scenario, data sources are mostly public; only a small portion of context information comes from the user-related context such as flight information, and facebook check-ins; therefore, we did not find a significant change in the cpu-time between lab and non-lab data sets.

7 CONCLUSIONS

Our proposed technique addresses a broad range of research challenges to achieve a powerful event-based system that can adapt to different scenarios and applications like those in intelligence community, multimedia applications, and emergency response. This is the starting step for combining complex models with big data.

References

- M. Naaman, S. Harada, Q.Y. Wang, H. Garcia-Molina, and A. Paepcke (2004). Context data in geo-referenced digital photo collections. *In Proceedings of the 12th annual ACM international conference on Multimedia.*
- M. Naaman, Y.J. Song, A. Paepcke, and H. Garcia-Molina (2004). Automatic organization for digital photographs with geographic coordinates. Digital Libraries. In Proceedings of the 2004 Joint ACM/IEEE Conference.
- R. Datta, D. Joshi, J. Li, and J.Z. Wang (2008). Image retrieval: Ideas, influences, and trends of the new age, ACM Computing Surveys (CSUR).
- R. Jain, and P. Sinha (2010). Content without context is meaningless, Proceedings of the international conference on Multimedia, ACM.
- W. Viana, J.Filho, J.Gensel, M. Villanova Oliver, and H.Martin (2007). PhotoMap-Automatic Spatiotemporal Annotation for Mobile Photos, Web and Wireless Geographical Information Systems, Springer.
- W. Viana, J. Bringel Filho, J. Gensel, M. Villanova-Oliver, and H. Martin (2008). PhotoMap: from location and time to context-aware photo annotations, Journal of Location Based Services, Taylor & Francis.
- X. Liu, R. Troncy, and B. Huet (2011). Finding media illustrating events, Proceedings of the 1st ACM International Conference on Multimedia Retrieval.
- A. Fialho, R. Troncy, L. Hardman, C. Saathoff, and A. Scherp (2010). What's on this evening? Designing User Support for Event-based Annotation and Exploration of Media, 1st International Workshop on EVENTS-Recognising and tracking events on the Web and in real life.
- L. Cao, J. Luo, H. Kautz, and T.S. Huang (2008). Annotating collections of photos using hierarchical event and scene models, Computer Vision and Pattern Recognition, 2008. CVPR 2008. IEEE Conference.
- J. Paniagua, I. Tankoyeu, J. Stöttinger, and F. Giunchiglia (2012). Indexing media by personal events, Proceedings of the 2nd ACM International Conference on Multimedia Retrieval.
- N.R. Brown (2005). On the prevalence of event clusters in autobiographical memory, Social Cognition, Guilford Press.
- A. Pigeau, and M. Gelgon (2005). Building and tracking hierarchical geographical & temporal partitions for image collection management on mobile devices, Proceedings of the 13th annual ACM international conference on Multimedia.
- B. Gong, U. Westermann, S. Agaram, and R. Jain (2006). Event Discovery in Multimedia Reconnais-

- sance Data Using Spatio-Temporal Clustering, Proceeding of the AAAI Workshop on Event Extraction and Synthesis.
- B. Gong, and R. Jain (2008). Hierarchical photo stream segmentation using context, Proceedings of SPIE, Multimedia content Access: Algorithms and System.
- P. Sinha, and R. Jain (2008). Classification and annotation of digital photos using optical context data, CIVR.
- A. Gupta, and R. Jain (2011). Managing Event Information: Modeling, Retrieval, and Applications, Synthesis Lectures on Data Management, Morgan & Claypool Publishers.
- R. Koymans (1990). Specifying real-time properties with metric temporal logic, Real-Time Syst., 2(4).
- R. Alur and T.A. Henzinger (1991). Logics and models of real time: A survey, J. W de Bakker, C. Huizing, W.P. de Roever, and G. Rozenberg, editors, REX Workshop, Springer.
- S. Rafatirad, A. Gupta, and R. Jain (2009). Event composition operators: ECO, Proceedings of the 1st ACM international workshop on Events in multimedia.
- S. Rafatirad, and R. Jain (2011). Contextual Augmentation of Ontology for Recognizing Sub-events, Semantic Computing (ICSC), 2011 Fifth IEEE International Conference.