## A NLP and Rule-Based Approach to Extract Spatial Entities and Relationships in Arabic Text

Atmane HADJI<sup>1,2,\*,†</sup>, Mohamed Khireddine Kholladi<sup>3,4,†</sup> and Farid Boumaza<sup>5,6,†</sup>

<sup>1</sup>University of Bejaia, Faculty of exact sciences, Department of Computer Science, 06000 Bejaia, Algeria

<sup>2</sup>LISI Laboratory, Computer Science Department, University Center A. Boussouf Mila, 43000 Mila, Algeria

<sup>3</sup>Department of Mathematics and Computer Science, Faculty of Exact Sciences , University of El-Oued , , HAMMA Lakhdar , El-Oued , Algeria

<sup>4</sup>MISC Laboratory of Abdelhamid Mehri university of Constantine 2, Algeria

<sup>5</sup>Computer Science Department, University of Mohamed El Bachir El Ibrahimi, Bordj Bou Arreridj 34030, Algeria

<sup>6</sup>LAPECI Laboratory, University of Oran1, Oran 31000, Algeria

#### Abstract

Keywords

Information extraction, spatial information, NLP Arabic, rules JAPE

### 1. Introduction

In recent years, the massive growth of digital information, particularly on the Internet and within Big Data, has highlighted the need to develop efficient information processing systems. This exponential data increase, especially in georeferenced information, has amplified the challenge of information overload, making quick and accurate access to relevant data increasingly crucial, especially in specialized fields like geographic information systems (GIS). In this context, spatial information extraction from raw texts has become a vital area of research, encompassing disciplines such as natural language processing (NLP), information extraction (IE), information retrieval (IR), and GIS [1].

Spatial information extraction, especially in the Arabic language, offers significant advantages across various sectors. It enriches geospatial databases, enhances the accuracy of geographic information systems [2], and optimizes location-based services (LBS) [3]. It also supports decision-making in critical fields such as urban planning, natural resource management, and disaster response. The extraction process involves transforming unstructured textual data into structured information, thereby identifying geospatial entities, relationships, semantic roles, and events for deeper analysis.

However, despite these potential benefits, spatial information extraction from Arabic texts remains a major challenge. Due to the morphological richness of the language and its semantic ambiguities, traditional information extraction methods, whether based on statistical techniques or machine learning, often fall short in addressing these challenges. The Arabic language presents linguistic and grammatical complexities that complicate the identification of georeferenced information, making integration into GIS systems even more challenging. This underscores the importance of developing advanced techniques that can effectively handle these linguistic specifics and overcome the limitations of traditional approaches.

Our approach leverages the complementary strengths of NLP to handle the linguistic intricacies of Arabic while addressing the growing needs of GIS users in the Arab world.

© 0 2024 Copyright for this paper by its authors. Use permitted under Creative Commons License Attribution 4.0 International (CC BY 4.0).

Proceedings of the International IAM'24: International Conference on Informatics and Applied Mathematics, December 04–05, 2024, Guelma, Algeria

 $<sup>^{*}</sup>$ Corresponding author.

<sup>&</sup>lt;sup>†</sup>These authors contributed equally.

 <sup>▲</sup> a.hadji@centre-univ-mila.dz (A. HADJI); kholladi@univ-eloued.dz (M. K. Kholladi); farid.pgia@gmail.com (F. Boumaza)
 ● 0000-0001-6706-6360 (A. HADJI); 0000-0002-3051-1317 (M. K. Kholladi); 0000-0002-9785-420X (F. Boumaza)

In this work, we aimed to address the challenges posed by spatial information extraction in Arabiclanguage texts, an underexplored field in GIS contexts. To this end, we developed innovative solutions based on NLP techniques and JAPE rules. The objective is to overcome the limitations of traditional approaches to structure geospatial knowledge and facilitate the indexing and extraction of spatial entities and their relationships.

In the first section, we introduce our new approach based on JAPE rules. Section 2 provides a review of related works on information extraction systems in various domains. In Section 3, we present the proposed approach along with the system architecture, detailing the components involved. Section 4 focuses on the application and implementation of our approach. Finally, in Section 5, we discuss the results obtained with our method and perform a comparative evaluation with other approaches.

### 2. Related works

Rule-based methods have proven their effectiveness in various areas of information extraction, not least thanks to their ability to capture specific relationships by applying defined syntactic and semantic rules. [4] reported a method for extracting and combining spatial and temporal information from Arabic texts that enhances search and exploration capabilities using the GATE (General Architecture for Text Engineering) architecture. [5] Introduced "drNER", a novel rule-based Named Entity Recognition (NER) method designed to extract dietary concepts, and this approach showed significant results for the extraction of evidence-based dietary recommendations.

In the bibliographic domain, [6] applied a rule-based information extraction process to bibliographic data, aiming to establish a database of relevant concepts, refine the retrieved data and automate the local retrieval process. [7] developed a system combining information extraction and ontology creation to facilitate the extraction and visualization of clinical information.

Furthermore, [8] addressed the challenge of automatic information structure extraction from PDF books, proposing an intelligent rule-based approach to accurately extract logical metadata from these documents widely used on the semantic web. [9] presented the VALET (Very Agile Language Extraction Toolkit) framework, a rule-based information extraction system that combines lexical, orthographic, syntactic and corpus-analytic information in a flexible syntax.

[10] proposed an approach integrating automatic natural language processing (ANLP) techniques, rules and gazetteers to extract spatial entities and their relationships from texts, offering a viable solution for enriching GIS with accurate spatial information. [11], demonstrated the effectiveness of a rule-based approach for extracting spatial relationships from annotated corpora, particularly for simple directional relationships. [12] also proposed a system that automatically generates extraction rules from complex Chinese literal features. [13] demonstrated how cross-linguistic alignment based on specific grammatical rules can enrich Open IE datasets for under-represented languages such as Brazilian Portuguese. Finally, [14] illustrated how AIS (Automatic Identification System) data from fishing vessels can be exploited to extract precise spatial information, aimed at improving marine resource management.

### 3. Proposed JAPE rule-based method

The rule-based method is a classic and widely used approach in the field of information extraction. This method relies on a set of predefined rules that are designed to identify and extract specific information from text or other types of data. These rules are usually expressed in the form of models or patterns that correspond to specific linguistic structures or patterns in the data.

The general architecture of the proposed approach Figure 1 consists of four distinct phases.

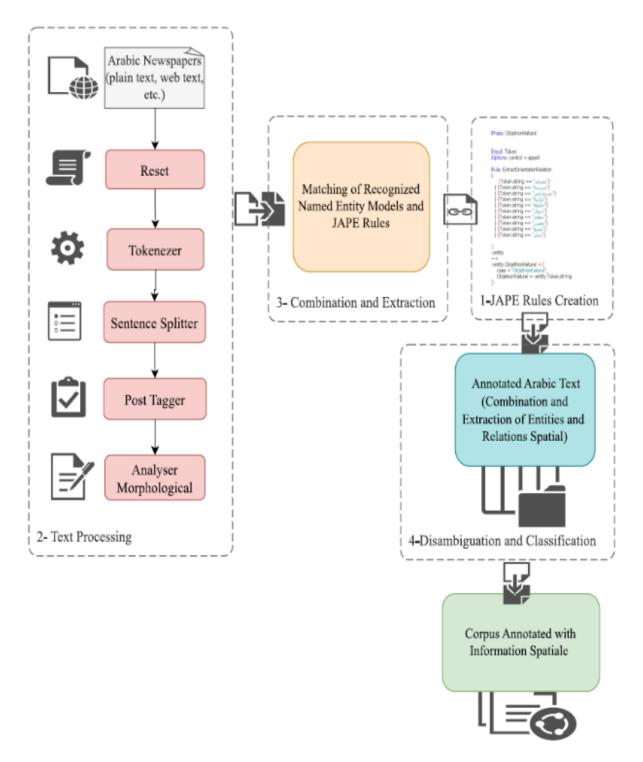


Figure 1: General architecture of proposed approach

### 3.1. Creation of JAPE rules

In the first phase, concepts related to Arab entities and spatial relationships are identified and collected. These concepts are then used to formulate specific JAPE rules [15]. which are used to annotate and extract relevant spatial information from Arabic texts. JAPE rules are advanced regular expressions developed in Java, enabling the detection of complex patterns in text.

JAPE rules offer significant flexibility in natural language processing, particularly for extracting information from unstructured text. Their main strength lies in the ease of adding or modifying new

rules. It is straightforward to integrate new words or expressions into an existing system without disrupting the functionality of previously defined rules. This ability to quickly update the rules based on domain evolution or analysis needs makes JAPE a particularly adaptable and efficient tool for tasks such as entity recognition and contextual information extraction.

### 3.2. Text processing

The second phase consists of applying natural language processing modules to prepare the raw text. This process includes steps such as normalization, tokenization and annotation of the spatial entities present in the text. These modules are crucial to ensuring that JAPE (Java Annotation Patterns Engine) rules can be applied efficiently and accurately.

### 3.3. Combination and Extraction

The third phase is based on the application of the JAPE rules created in the first phase. These rules are used to associate text segments with defined classes, subclasses or instances. This phase is essential for automatically extracting structured spatial information from unstructured text, taking into account the linguistic and contextual specificities of the Arabic language.

### 3.4. Disambiguation and classification

The fourth phase focuses on disambiguation and classification of the extracted spatial entities. This step ensures that each entity and relationship is correctly interpreted in its specific context. JAPE rules are also used here to refine the results, applying disambiguation and classification criteria to improve the accuracy of the extracted data.

### 4. Application and realization

### 4.1. Implementation phase

Our JAPE rule-based system architecture consists of two main phases, each playing a crucial role in the extraction of geographic information from natural language text (Figure 2). The first phase uses advanced Natural Language Processing (NLP) techniques to prepare and normalize text data. This preparation includes text cleaning, sentence segmentation and initial annotation of linguistic elements, facilitating better rule application.

The second phase focuses on matching JAPE rules to extract specific information. This phase involves the definition and creation of rules, the matching of these rules with the text, disambiguation and the extraction of relevant information. Finally, post-processing is carried out to filter and structure the extracted data, making it ready for further analysis or integration into geospatial databases. Together, these phases ensure accurate and efficient information extraction, tailored to the needs of geographic analysis.

### 4.2. Application environment

We have chosen to use the GATE environment, a linguistic engineering framework developed by the University of Sheffield and widely adopted since its first release in 1996 for teaching and research. GATE offers a suite of reusable processing resources in JAVA, integrated into an information extraction system called ANNIE (aNearly-New Information Extraction System) [16].

By default, ANNIE is configured for languages other than Arabic. To adapt this tool to our target language, we will use specialized components such as the Arabic tokenizer, sentence splitter, POS tagger and Arabic morphological analyzer. To avoid interference with previous executions, we'll apply the "reset" option to remove all traces of previous processes. Annotations in GATE will be performed

Loaded Processing resources		1 1	Selected Processing resources	
Name	Туре		! Name	Туре
ME JAPE Objet Non Naturel	JAPE Transducer		🕘 🧽 Document Reset	Document Reset PR
APE Location	JAPE Transducer		🌒 🆒 Arabic Tokeniser	Arabic Tokeniser
📲 JAPE Objet Naturel	JAPE Transducer		ANNIE Sentence Splitter 0001A	ANNIE Sentence Splitter
1APE Relarion Topologique	JAPE Transducer	>>	🌒 🛸 ANNIE POS Tagger	ANNIE POS Tagger
14PE RelationOrientation	JAPE Transducer		🌒 🍾 GATE Morphological analyser	GATE Morphological analyser
APERelationDirection	JAPE Transducer	<b>«</b>		
APERelationDistance	JAPE Transducer			
Phase 02			Pha	ase 01
٢	>			

Figure 2: Phases of our approach

by selecting words in the text and creating new annotation categories, enabling precise extraction of geographical features and other relevant information.

### 4.3. Phase One: NLP techniques

The first phase of our architecture implements NLP techniques that are essential for processing and understanding natural language text. The aim of this phase is to prepare the textual data in such a way as to facilitate the extraction of relevant information, bearing in mind that we have used the same dataset or corpus discussed in [1].

### 4.3.1. Linguistic pre-processing

The cleaning of Arabic text is an essential step before applying Natural Language Processing (NLP) techniques. Here are the main steps specific to the cleaning of Arabic texts:

- **Removal of diacritical characters (Tashkeel):** Arabic texts may contain diacritics (harakats) such as Fatha, Damma, Kasra and so on. These diacritics can be removed, as they are often unnecessary for analysis;
- **Removal of special characters and punctuation:** As in other languages, special characters (such as !, @, #, etc.) and punctuation can be removed to simplify the text;
- Character standardization: In Arabic, some characters can be written in more than one way.
   For example, أ, أ, and l are often normalized to l. Similarly, ی can be transformed into .
- **Removing superfluous spaces:** Arabic texts may contain multiple spaces or spaces before or after punctuation. These spaces need to be normalized to ensure correct analysis.

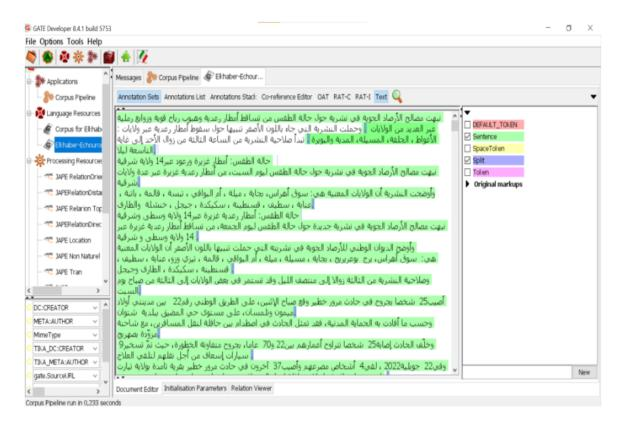


Figure 3: Execution of Sentence Splitter in GATE

These cleaning steps are crucial to obtaining accurate and relevant results when analyzing Arabic text using Automatic Natural Language Processing (ANLP) techniques. Properly cleaned text reduces noise and errors, enabling analysis algorithms to better understand the complex linguistic structures of Arabic, improve the accuracy of results and ensure better interpretation of textual data. Thus, these cleaning practices are essential for any NLP application, be it named entity recognition, text classification or machine translation.

### 4.3.2. Application of TALN techniques

TALN techniques such as Document Reset, Arabic Tokeniser, Sentence Splitter, Post Tagging and Morphological Analyser were explained in detail in the next sections. In this study, we will focus on the practical application of these techniques using the GATE platform [17]. This in-depth exploration is intended to provide a better understanding of GATE and to serve as a practical guide to its use, particularly in the context of Arabic text. Given that online documentation is relatively limited, this chapter plays a vital role in filling this gap and offering clear instructions for taking full advantage of GATE's features.

### 4.3.3. Sentence Splitter

Figure 3 shows a visualization of GATE during the Sentence Splitter step. This step splits the text into distinct sentences, improving the accuracy of syntactic and grammatical analyses.

### 4.3.4. Tokenization

Figure 4 shows a screenshot of the GATE platform, illustrating the tokenization process. It shows how GATE segments text into basic units (tokens) for further linguistic analysis.

File Options Tools Help			
🏘 🚳 🏘 🔆 🗱			
G GATE ^	Messages 🎥 Corpus Pipeline 💣 Echouroul-El ab		
8- KApplications	Annotation Sets Annotations List Annotations Stad: Co-reference Editor OAT RAT-C RAT-I Text		•
	وحسب مصادر من مؤسسة التسبير السياحي بالشرق، فإن عدد الأجاب المتوافدين على مختلف القنادق والمركبات السياحية النابعة للمؤسسة، أضحى في تزايد مستمر خلال فعل الصيف الحالي، بعد ما استقبل فندق يوفارون بالفل في سكيكدة عددا من السياح الليبيين، فيما يستقبل فندق الهضاب بسطيف هذه الأيام عددا من السياح التونسيين، فيما ينتظر مركب حمام قرقور وصول وقد أخر بضم أريد من100 سائح لبيي في الفترة الممتدة بين10 و17 سيتمبر المقبل، وهو ما من شأنه النرويج للموافع السياحية الداخلية لاستقطاب أكبر عدد من السياح رفت ولاية الطارف، منذ مطلع الأسبوع الجاري وإلى غابة نهار أمس الأرجاء، سلسلة حراق كثيرة ومتجددة عبر عديد رفت ولاية الطارف، منذ مطلع الأسبوع الجاري وإلى غابة نهار أمس الأرجاء، سلسلة حراق كثيرة ومتجددة عبر عديد		
- 11 JAPE Objet Nature - 11 JAPE Objet Non Ni - 11 JAPE Location - 11 RelationDistance	المشادي والبلديات، حيث ما ان ثنهي المصالح المشتركة لكل من محافظة العابات والحماية المدنية والدرك بمساعدة مروحية عسكرية، عملها في أخماد النيران حتى تتجدد ألسنة النيران في الاشتعال، على طول الأسبوع أخرها أمس حرائق اندلعت في كل حمام بني صالح وتوجحاز الحدوديتين، الطارف عاصمة الولاية، يوتلجة، الذرعان، المنفعت حصيلة ضحايا حادث سير وقع أمس الجمعة، في ولاية فسنطينة شمال شرق الجزائر إلى18 فتيلا، إلى منفعت منطقة المنار الكبير غرب عاصمة ولاية جيجل المزايد من الإعتداءات على أصحاب المركيات الذي يوتون المودت منطقة المنار الكبير غرب عاصمة ولاية جيجل المزايد من الإعتداءات على أصحاب المركيات الذي يقومون		
- 41 JAPE Topologique - 41 JAPE RelationDirec * <	يزيارة هذا الفضاء الساحلي الخلاّت والذي حولته بعض العصابات التي تنشط على مستوى هذا الموقع السياحي الى Type Set Start End 1d Features	*	
C DC:CREATOR ~ ^ ^	Tolen 125 130 18016 {\ind=word, length=5, string=4_obs}, type=arabit} Sentence 125 247/36082 {} Tolen 131 138 18018 {\ind=word, length=7, string=4_obs}, type=arabit}	^	
C MimeType V C TIKA_DC:CREATOR V C TIKA_META:AUTHOR V	Toten         139         143         18020 (Indeword, length=4, string=c,ull, type=arabit.)           Toten         149         147         18022 (Indeword, length=3, string=c, type=arabit.)           Toten         144         147         18022 (Indeword, length=3, string=c, type=arabit.)           Toten         144         147         18022 (Indeword, length=4, string=c, type=arabit.)           Toten         144         147         18022 (Indeword, length=6, string=c, III, type=arabit.)	•	
C gate.SourceURL	9269 Annotations (0 selected) Select:		New
< >	Document Editor Initialisation Parameters Relation Viewer		

Figure 4: Execution of Tokenization in GATE

### 4.3.5. Post Tagging and Morphological Analyser

Morpho-syntactic tagging (Post Tagging) and morphological analysis (Morphological Analyser) are essential processes in automatic natural language processing, particularly when integrated into advanced systems such as GATE (General Architecture for Text Engineering) [18]. In this context, these steps are exploited by JAPE (Java Annotation Patterns Engine) rules, which enable sophisticated annotation patterns to be defined for detecting specific linguistic structures within a corpus. When JAPE rules are executed, the annotations generated by Post Tagging and morphological analysis enrich the corpus by adding detailed metadata on grammatical categories and word morphological structure. Although these annotations do not affect the visible display of the text, they play a crucial role in providing invisible but fundamental information for subsequent linguistic analysis and accurate information extraction.

### 4.4. Second phase: Application of JAPE rules

The second phase focuses on the application of JAPE rules for the extraction of specific spatial information. This phase follows the well-defined steps between rules and spatial information, i.e. the classification of spatial entities and relationships according to the following table

The Table 1 below presents a classification of spatial entities, including natural entities, non-natural entities and entities corresponding to place names or locations.

The Table 2 presents a classification of spatial relationships, detailing the following categories: topological relationships, directional relationships, distance relationships and orientation relationships. These categories help us understand how spatial entities position, orient and relate to each other in a given space. Topological relations describe relationships of contiguity or inclusion, directional relations indicate relative orientations, distance relations measure distances between entities, and orientation

## Table 1Spatial Entities classes

Table 1	Spatial Entities classes		
	Classes	Instances	
	Natural Object	جبل، واد، هضبة، شاطئ، غابة، بحر، نهر، صحراء، تلة، بحيرة	
Spatial Entities	Building Object	مسجد، مدرسة، مستشفی، مکتبة، جامعة، سوق، مطعم، مقهی، مصنع، محطة، مطار، فندق، جسر، کنیسة، معبد، ملعب، دار	
	Location	جيجل، الطاهير، الأمير عبد القادر، الشقفة، القنار نشفي، تاكسنة، العوانة،	

### Table 2

Spatial Relations classes

Table 2	Spatial Relations classes		
	Classes	Instances	
	Topological		
Spatial Relations		بعض؛ جزء؛ بضع؛ بين؛ وسط؛ داخل؛ في؛ على ؛ على مستوى؛ على محور؛ على حافة؛ بحانب؛ حول؛ قرب؛ خلف؛ أمام	
	Direction		
		شمال؛ جنوب؛ شرق؛ غرب؛ شمال شرق؛ شمال غرب؛ جنوب شرق؛ جنوب غرب؛ نحو؛ باتحاہ؛ صوب؛ قصد؛ عبر؛ من خلال؛ حتى؛ نحو الأعلى؛ نحو الأسفل؛	
	Distance		
		مسافة؛ على بعد؛ تبعد؛ قرب؛ دنو؛ على قرب؛ قصيا؛ قريب من؛ بعيد عن؛ على مسافة؛ بعيد نسبياً؛ قريب نسبياً؛ على مسافة قصيرة؛ على مسافة طويلة	
	Topological		
		بعض؛ جزء؛ بضع؛ بين؛ وسط؛ داخل؛ في؛ على ؛ على مستوى؛ على محور؛ على حافة؛ بحانب؛ حول؛ قرب؛ خلف؛ أمام	

relations specify alignments or angles between them.

### 4.5. Creation of JAPE Rules

A JAPE grammar consists of a set of phases, each containing a series of pattern/action [15]. The phases execute sequentially, forming a cascade of finite-state transducers on the annotations. The left-hand side (LHS) of the rules comprises an annotation pattern description, while the right-hand side (RHS) contains instructions for manipulating the annotations. Matching annotations on the LHS of a rule can be referenced on the RHS using labels attached to pattern elements. Below is an example of a JAPE rule (Figure 5) for extracting named entities from the "Non-Natural Object" class containing specified

Phase: ObjetnonNaturel

Input: Token Options: control = appelt

Rule: ExtractOrientationRelation



Figure 5: Example of JAPE rule

instances: صحراء (sea), بحر (plateau), شاطئ (beach)، غابة (forest), واد (valley), واد (sea), مصحراء (sea), محراء (desert), نهر (river).

### 4.6. Rule Matching

The defined rules (Figure 5) are applied to the text or data to identify segments that match the specified patterns. A rule could be designed to identify geographic entities by searching for phrases containing keywords such as "region," "city," or "country." In our method, the option control = appelt is used to specify that the rules should be executed sequentially. This ensures that each rule is applied in a precise order, thereby maximizing the accuracy of the extraction.

### 4.7. Information Extraction

When matching segments are identified, relevant information is extracted (Figure 6). This may include capturing specific words or phrases or identifying relationships between different entities. For example, the rule "Extract Natural Object" in our JAPE script checks for text matching one of the specified

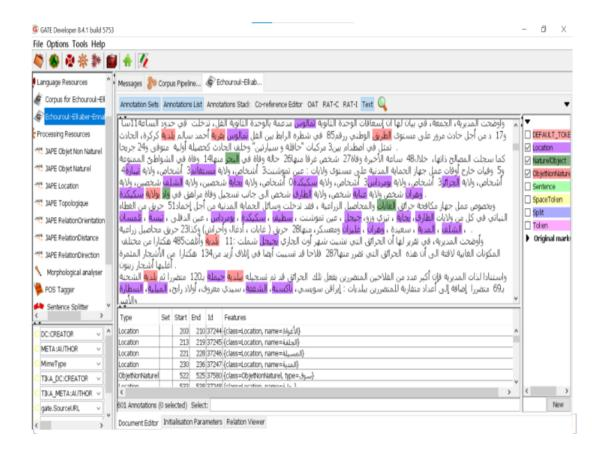


Figure 6: Extraction of spatial information based JAPE Rules

instances in a list of natural objects, such as غابة (forest), على (valley), or عر (sea). When a token matches a word in the text, a named entity "Natural Object" is created, and specific attributes, such as class = "Natural Object" and type (containing the character string of the identified entity), are associated with this entity.

## 5. Results and Evaluation

In this section, we examine the results of experiments aimed at evaluating the effectiveness of our spatial information extraction system, which uses JAPE rules. This method is based on applying these rules to automatically extract spatial entities and relationships from a corpus of Arabic texts.

To evaluate and compare the methods we studied, we will use metrics: Precision, Recall, and F-scale. Precision refers to the correctness of the retrieval, while recall refers to the completeness of the retrieval. The F-measure provides the harmonic mean between precision and recall [17].

According to [18]:

• Precision is the fraction of the valid annotations over the total number of identified annotations. It is formally defined as:

$$Precision = (Correct)/(Correct + Spurious)$$
(1)

• Recall is the fraction of the valid annotations over the total amount of annotations. It is formally defined as:

$$Recall = Correct / (Correct + Missing)$$
<sup>(2)</sup>

# Table 3Distribution of annotations spatial entities and relations

Table 3						
Distribution of annotations spatial entities and relations						
NewsPaper Spatial Entity Spatial Relation Total Words						
Total	611	197	9008			

#### Table 4

Results of Distribution of spatial entities and relationships

Spatial Entity			Spatial Relation			
Location	Natural	Building	Direction	Orientation	Topological	Distance
301	45	265	88	58	39	12

#### Table 5

**Evaluation Annotation Metrics** 

Source Correct		Incorrect	Missing
Newspaper	635	64	109

• F-measure is defined as the harmonic mean of two factors, precision and recall. It is formally as:

$$F - mesure = (2 * Precision * Recall) / ((Precision + Recall))$$
(3)

The following Tables present the evaluation results for the extraction of information related to natural disasters. The corpus used for this evaluation is the same as described in the study (Hadji et al., 2024), comprising a total of 9,008 words extracted from four different Algerian newspapers. This corpus was annotated to identify 908 spatial information elements, of which 611 are spatial entities and 197 are spatial relationships. The results obtained (Table 3) show the distribution of annotations across the different newspapers and indicate that spatial entities make up the majority of annotations, representing 68.4% of the total, while spatial relationships account for 31.6%.

The results (Table 4) show that the most frequently annotated spatial entities are non-natural objects (265) and places (301), while natural objects are less represented. This may reflect a focus on entities deemed more relevant in the contexts of the newspapers studied. Regarding spatial relationships, directional relationships are the most commonly annotated (88), followed by orientation relationships (58). Topological and distance relationships are much less frequent, which could indicate that they are considered less important or less complex in the analyzed corpora.

The following Table 5 shows the number of correct, incorrect, and missing annotations for Algerian newspapers. This data provides an assessment of the accuracy of spatial annotations performed on press articles, offering an overview of the quality of the results obtained during the extraction process.

### 6. Analysis and Discussion

In evaluating the effectiveness of our proposed JAPE rule-based approach for extracting spatial information from Arabic texts, we compared our results with those of various other methodologies, including rule-based and hybrid approaches. The following table summarizes the precision, recall, and F-measure of each method.

### 6.1. Analysis

• **Precision:** Our approach demonstrates a high precision of 0.90, indicating that 90% of the spatial information extracted is relevant and correct. This is a significant advantage, especially

## Table 6Performance Evaluation Metrics

	Precision	Recall	F-measure
Our Approach	0.90	0.85	0.87
[4] Based Rule	0.80	0.91	0.85
[19] Based Rule	0.85	0.88	0.85
[1] Hybrid	0.93	0.95	0.94

in applications where accuracy is paramount, such as in disaster response scenarios or when processing sensitive geographic data. In comparison, the rule-based methods [4] and [19] show lower precision values of 0.80 and 0.85, respectively. This discrepancy suggests that while these methods can recall a broader range of information, they may also include a higher number of false positives.

- **Recall:** In terms of recall, our approach achieves a score of 0.85, which indicates a solid ability to capture a significant proportion of the actual relevant spatial information present in the texts. Although this recall rate is lower than that of [4] (0.91), it remains competitive, especially when considering that higher recall often comes at the cost of lower precision. The approaches based on rules [19] and the hybrid method exhibit similar performance levels in recall, with scores of 0.88 and 0.95, respectively. This suggests that while our method may miss some relevant entities compared to the others, it does so while maintaining a high level of accuracy.
- **F-measure:** The F-measure, which balances precision and recall, is another critical metric for assessing the overall performance of the approaches. Our method achieves an F-measure of 0.87, which reflects a strong performance overall. The hybrid approach [1] leads in this area with an impressive F-measure of 0.94, underscoring the effectiveness of combining different techniques to leverage their respective strengths. While our approach does not outperform this hybrid model, it still outshines the purely rule-based approaches, [4] and [19], which both yield lower F-measure scores of 0.85.

### 6.2. Discussion

The analysis indicates that while our JAPE rule-based method excels in precision, making it a robust option for applications that require accuracy, it falls slightly behind in recall compared to some other methods. This presents a critical trade-off in the context of information extraction: achieving a high precision often limits the breadth of recall. The hybrid method, although potentially more complex to develop and implement, demonstrates the highest overall effectiveness, suggesting that a combined strategy could yield the best results in future applications.

Moving forward, our findings advocate for a nuanced approach to spatial information extraction that considers the specific requirements of each task. For instance, in scenarios where precision is paramount, our JAPE method stands out as an ideal choice. Conversely, for applications requiring extensive coverage of information, exploring hybrid methodologies could enhance performance significantly. Further research could involve developing a hybrid model that integrates the best features of our JAPE approach with the comprehensive capabilities of hybrid and machine learning methods, aiming to improve both precision and recall without sacrificing efficiency.

## 7. Conclusion

This research introduced an innovative approach for extracting spatial information from Arabic texts within Geographic Information Systems (GIS), utilizing JAPE rule-based techniques. This methodological choice proved effective for annotating and identifying spatial entities, such as natural objects, artificial objects, and locations, as well as spatial relations, including distance, topology, orientation, and directional relationships. The use of JAPE rules presents several advantages: it simplifies the creation of specific linguistic patterns, making it a swift and suitable solution for systems with focused objectives where ambiguities are minimal. Thus, for targeted applications and well-defined contexts, the JAPE approach ensures reliable and systematic extraction of spatial information.

However, our study also highlighted the limitations of this approach in addressing the linguistic nuances of the Arabic language, which often require labor-intensive manual adjustments and advanced linguistic expertise. In comparison, ontology-based and machine learning methods, though promising in terms of generalization and adaptability, demand significant resources to build comprehensive ontologies and annotated datasets, making them less accessible for applications requiring rapid deployment.

In conclusion, our work underscores the relevance of the JAPE rule-based approach for extraction systems where simplicity and quick implementation are paramount. For future applications, it would be beneficial to explore the hybridization of this method with machine learning and deep learning techniques, aiming to combine their precision with the adaptability and contextualization capacities that these approaches offer. Such a combination could lead to more robust and versatile spatial information extraction systems, tailored to the diverse challenges presented by Arabic texts and GIS contexts.

### **Declaration on Generative Al**

The author(s) have not employed any Generative AI tools.

### References

- A. Hadji, M.-K. Kholladi, N. Borisova, Enhancing spatial information extraction from arabic text: A hybrid approach with ontology and rule-based, Ingenierie des Systemes d'Information 29 (2024) 1261.
- [2] A. J. Aguilar, A. Pinos-Navarrete, C. Domingo Jaramillo, M. L. de la Hoz-Torres, Geographic information systems and web gis in higher education: a collaborative tool for the analysis of accessibility in the urban and built environment, in: Teaching Innovation in Architecture and Building Engineering: Challenges of the 21st Century, Springer, 2024, pp. 401–415.
- [3] K. R. Reddy, V. Sharma, M. Anusha, S. Jhade, B. Dhanasekaran, Progressive collaborative method for protecting users privacy in location-based services, in: MATEC Web of Conferences, volume 392, EDP Sciences, 2024, p. 01089.
- [4] A. Feriel, M. Kholladi, Automatic extraction of spatio-temporal information from arabic text documents, Int. J. Comput. Sci. Inf. Technol 7 (2015) 97–107.
- [5] T. Eftimov, B. Koroušić Seljak, P. Korošec, A rule-based named-entity recognition method for knowledge extraction of evidence-based dietary recommendations, PloS one 12 (2017) e0179488.
- [6] V. Makhija, S. Ahuja, Rule based text extraction from a bibliographic database., DESIDOC Journal of Library & Information Technology 38 (2018).
- [7] S. Jusoh, A. Awajan, N. Obeid, The use of ontology in clinical information extraction, in: Journal of Physics: Conference Series, volume 1529, IOP Publishing, 2020, p. 052083.
- [8] A. Alamoudi, A. Alomari, S. Alwarthan, et al., A rule-based information extraction approach for extracting metadata from pdf books, ICIC Express Letters, Part B: Applications 12 (2021) 121–132.
- [9] D. Freitag, J. Cadigan, R. Sasseen, P. Kalmar, Valet: Rule-based information extraction for rapid deployment, in: Proceedings of the Thirteenth Language Resources and Evaluation Conference, 2022, pp. 524–533.
- [10] N. Hassini, K. Mahmoudi, S. Faiz, A hybrid approach for spatial information extraction from natural language text, in: 2023 20th ACS/IEEE International Conference on Computer Systems and Applications (AICCSA), IEEE, 2023, pp. 1–8.
- [11] Q. Qiu, Z. Xie, K. Ma, Z. Chen, L. Tao, Spatially oriented convolutional neural network for spatial relation extraction from natural language texts, Transactions in GIS 26 (2022) 839–866.

- [12] Y. Liao, J. Hua, L. Luo, W. Ping, X. Lu, Y. Zhong, Aprcoie: An open information extraction system for chinese, SoftwareX 26 (2024) 101649.
- [13] X. Zhao, A. Rios, Utsa-nlp at chemotimelines 2024: Evaluating instruction-tuned language models for temporal relation extraction, in: Proceedings of the 6th Clinical Natural Language Processing Workshop, 2024, pp. 604–615.
- [14] L. Zhong, J. Wu, Q. Li, H. Peng, X. Wu, A comprehensive survey on automatic knowledge graph construction, ACM Computing Surveys 56 (2023) 1–62.
- [15] D. Thakker, T. Osman, P. Lakin, Gate jape grammar tutorial, Nottingham Trent University, UK, Phil Lakin, UK, Version 1 (2009).
- [16] Gate.ac.uk, JAPE: Regular Expressions over Annotations, https://gate.ac.uk/sale/tao/splitch8.html, 2024. Last accessed July 23, 2024.
- [17] A. Hadji, M. K. Kholladi, Advanced nlp methods for disaster information extraction: Analyzing jape rules, ontologies, and machine learning approaches, in: Proceedings of the 3rd International Conference on Computer Science's Complex System and their Application (CCSA'2024), Computer Science Book Series, Springer Nature, 2024. In press.
- [18] A. Hadji, M.-K. Kholladi, Automatic opinion extraction from football-related social media: A gazetteer and rule-based approach, NCAIA'2023 (2023) 61.
- [19] S. Panda, A. Pradhan, V. Behera, A. Mohanty, A rule-based information extraction system, International Journal of Innovative Technology and Exploring Engineering 8 (2019) 1613–1617.